Town of Lee Master Plan 2016

Presentation of Survey Results to Select Board December 7, 2015



Ten year plan 2016-2026

Committee Members

- Ed Bannister
- Ryan Crosbie
- Gail Smith
- Lou Ann Griswold

Special thank you to Barb Wauchope

Purpose

Provides a vision for the town

- Serves as a reference for town planning
- Guides decision-making concerning:
 - Zoning ordinances
 - Budgets
 - Capital improvements and
 - Growth-related issues

Process

- Gathered feedback from departments, committees, and commissions to help develop appropriate survey questions
- Gathered data & guidance from Strafford County Regional Planning Office & Lee Planning Board
- Sent post card notifications to all Town residents
- Set up an informational display on Voting Day— March 2015

Process

- Developed a questionnaire
- Piloted the questionnaire and modified it based on feedback
- Conducted a survey using the questionnaire

Survey Process

- Questionnaire sent via standard mail to 561 households
 - Used randomization in attempt to eliminate bias
- Online access
 - Announced in E-Crier in July and August
 - Invitation sent out to all E-Crier subscribers
 - Open for two months
- Hard copies made available in July and August at
 - Library
 - Town Hall
 - Transfer Station

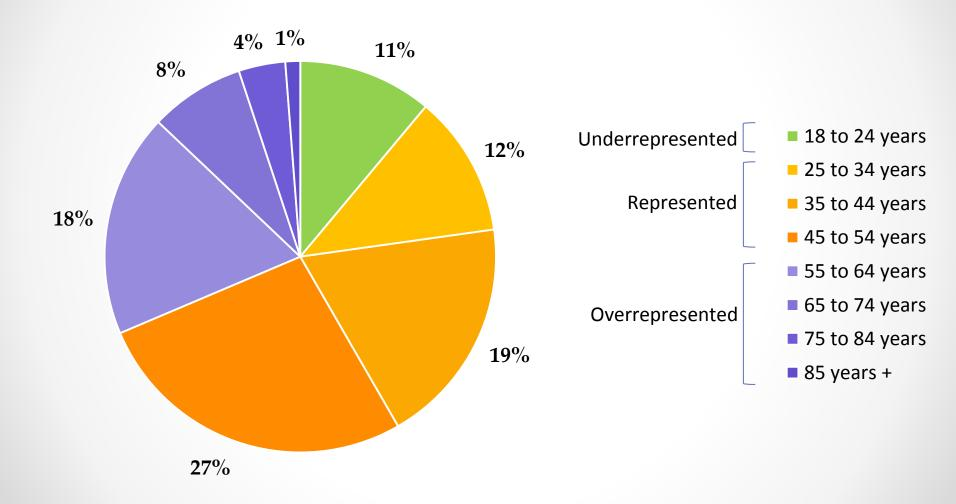
Sample

Sample Set	Returns
Randomized	174 (31% return rate)
Online	166
Hard copy	50
Total	390

Adequacy of Data

- Compared samples to the total population of Lee based on 2010 census
- Compared each sample set to the census data
 - No sample set matched the census data exactly (by age)
 - The sample sets were similar to one another
- Combined the sample sets for all data analysis

Respondents

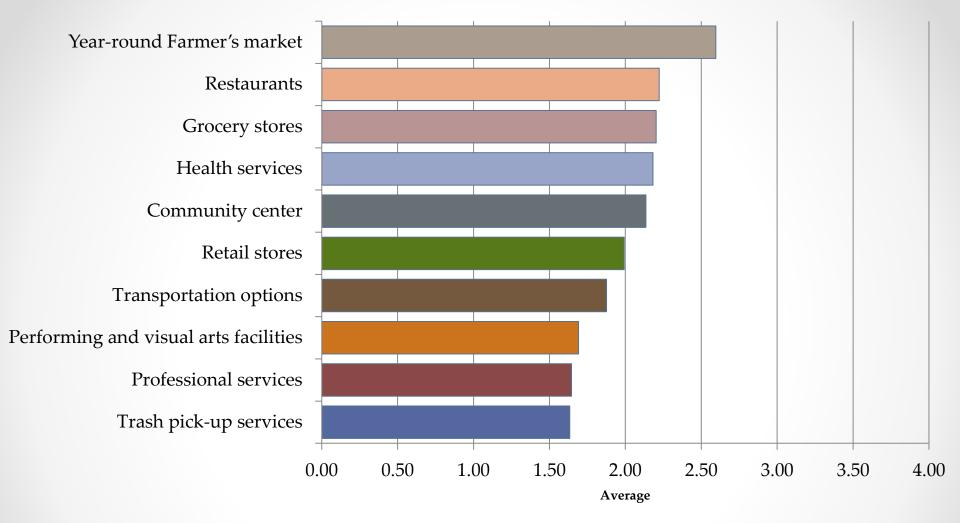


Data Analysis

Options for rating

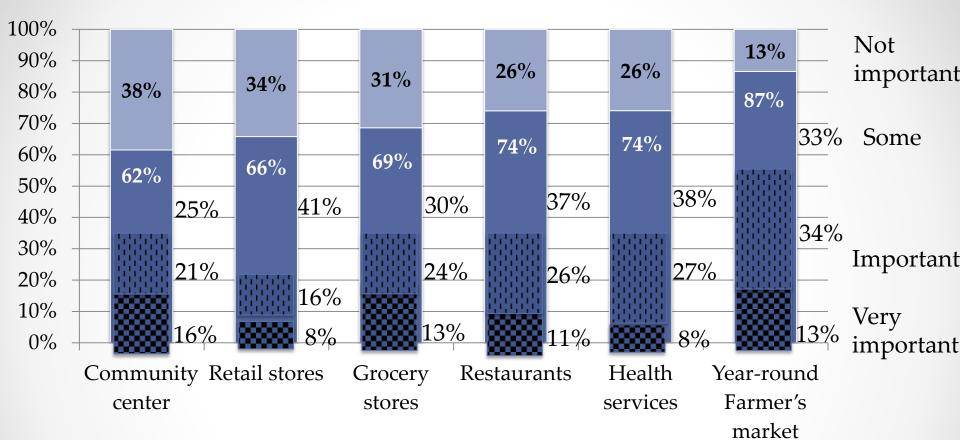
	Points
 Not important at all 	1
 Somewhat important 	2
o Important	3
Very important	4

Services Needed in Lee for the Next Ten Years



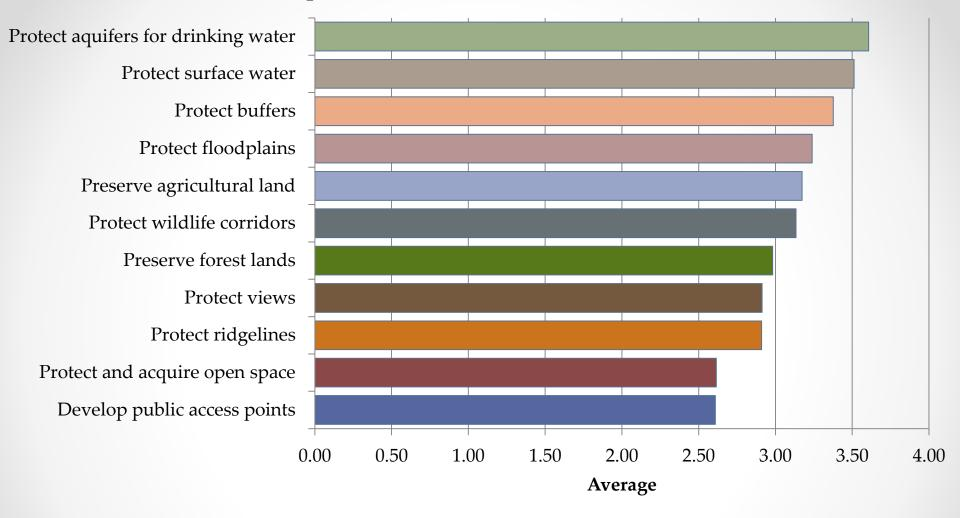
- Having year-round farmer's market is most important
- Restaurants, grocery stores, health services, &
 a community center were all important

Services Needed in Lee for the Next Ten Years



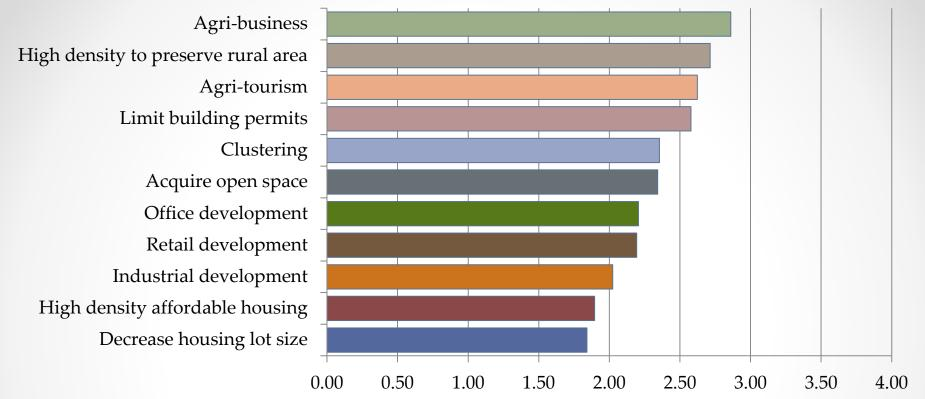
- Having year-round farmer's market is most important
- The availability of businesses is important: retail, restaurants, grocery stores

Importance of Natural Resources in Lee



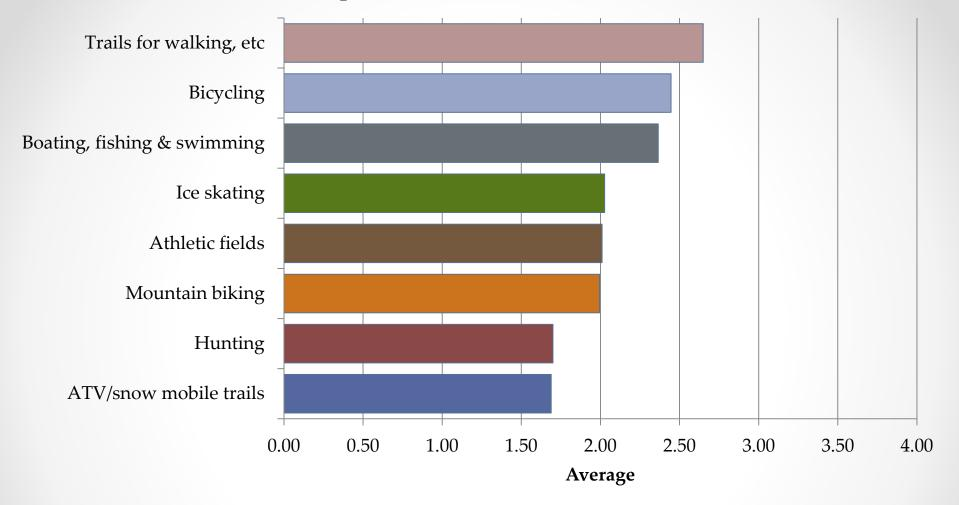
- This category was important in all factors
- All rated at least somewhat important
- Water-related resources rated most important, followed by agriculture and forested/wildlife lands

Use & Development of Land



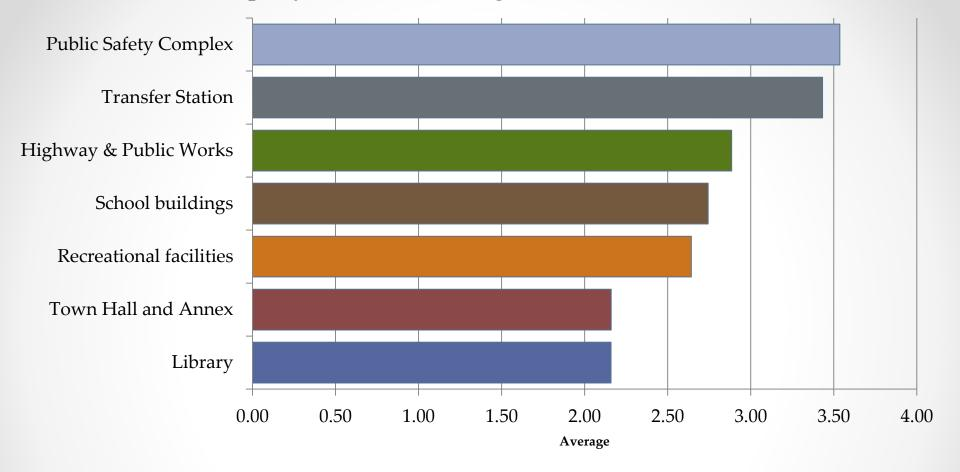
- Areas of high importance to residents were to preserve:
 - agriculture
 - rural areas
 - open space
- Furthermore, they said
 - limit building permits
 - encourage clustering of housing
- Also identified office, retail & industrial development as important, but less so

Use & Development of Land for Recreational Activities

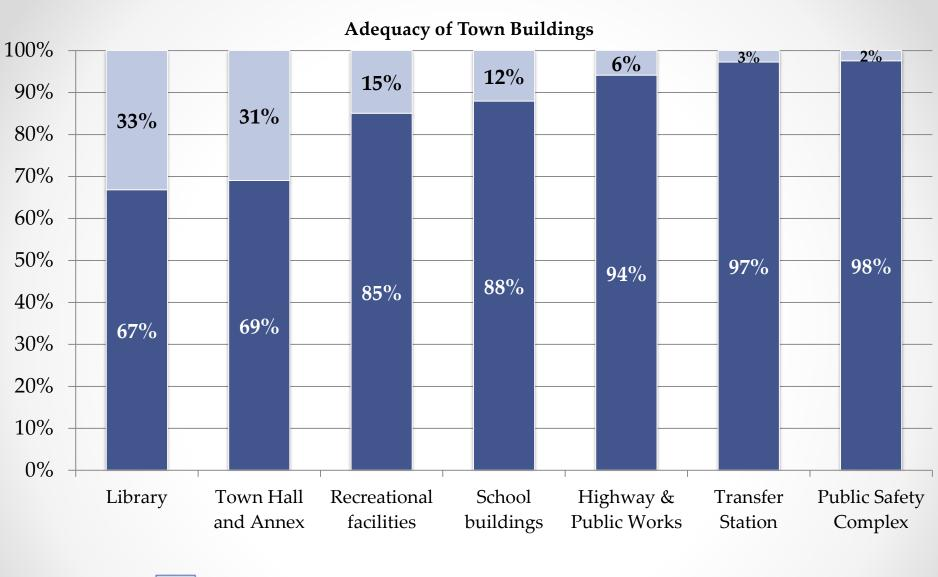


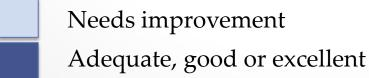
 Trails for walking, bicycling, and water activities were rated the highest

Adequacy of Town Buildings for the Next Ten Years

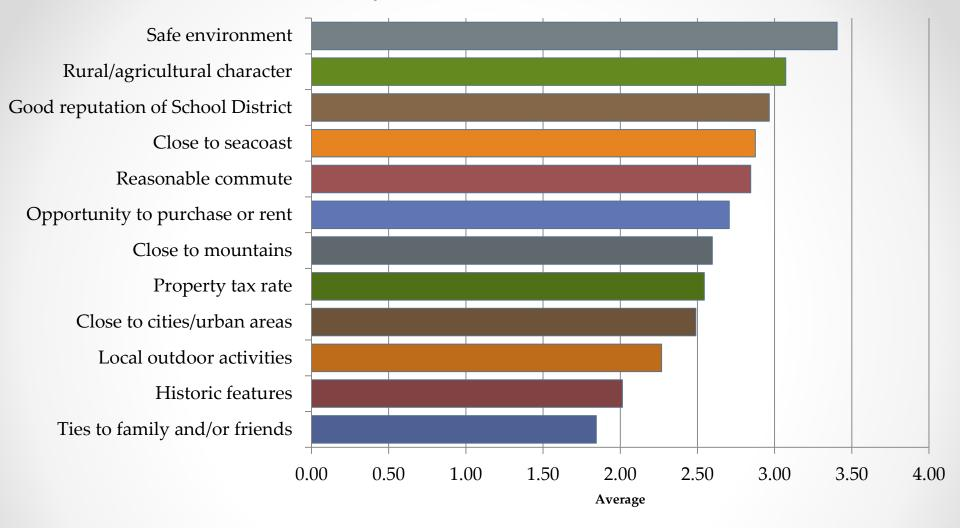


- All town buildings considered adequate
- Those with the highest rating were:
 - Public Safety Complex
- Transfer Station



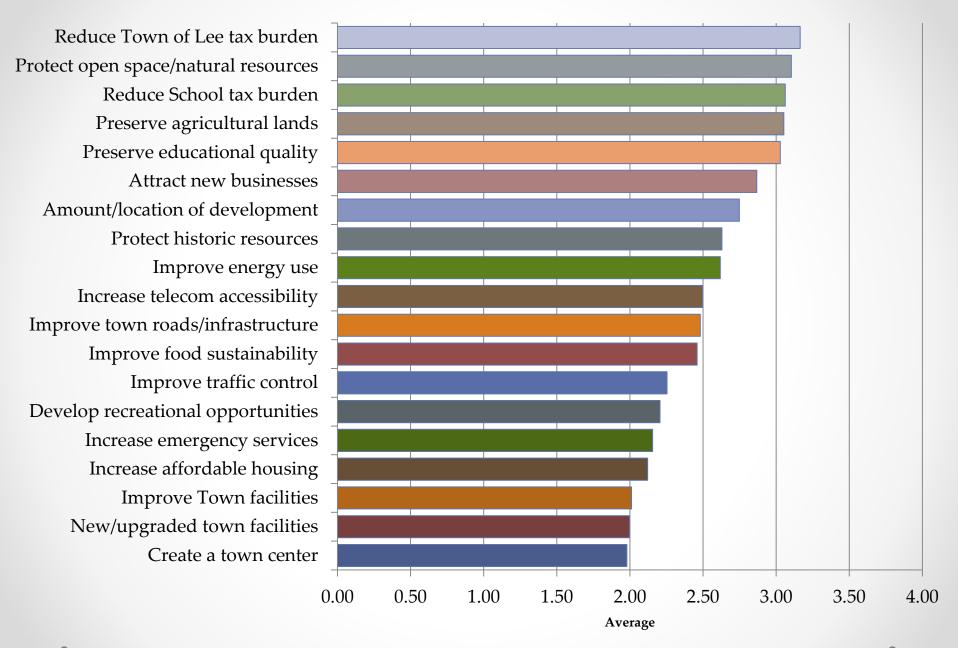


Why Did You Choose Lee?



 Safe environment, rural character, and reputation of the schools rated the highest

General Issues



General Issues

- General issues reflect the detailed data just presented
- The tax burden (Town taxes and School) are very important
- Ranked lowest:
 - Improving, building/upgrading Town facilities
 - Creating a Town Center

Written Comments on Surveys

(in order of frequency)

Business & housing development	31
School and town tax burden	30
 Adequacy of town buildings 	15
Open space, rural character,& environmental resources	15
Bike paths, sidewalks, & walking paths	12
Library & community center	12

Using the Survey Data

- Departments, Committees, & Commissions
 - Use the survey data to guide goal-setting and develop written action items for submittal to the Master Plan Committee

- Master Plan Committee
 - Incorporate all data & input to draft the Master Plan
 - Public meeting for review and modification
 - Present to Planning Board for adoption
 - Present to Select Board

Chapters

Our Town

- Historical perspective
- Community character
- Vision

Natural resources

- Water resources (rivers, streams)
- Lakes, ponds
- Ground water & wells
- Wetlands
- Animal life
- Plant life

Land use

- o Agriculture
- Conservation
- Residential
- o Commercial

Transportation

- Roads
- Bike paths
- Walking paths

Community resources

- o Parks
- Recreation
- Library
- Meeting spaces
- Safety: Police & Fire
- o School

Final Master Plan Availability

Online

Planning Board Office (bring thumb drive)

Library